



What are we doing?

- 1. A regional sustainable 25 year written/physical implementation plan.
- Done through an extensive regional inclusionary process
 (InCommons & Basecamp)
- Will include policy and funding recommendations
- 4. Immediate implementation through 26 activities



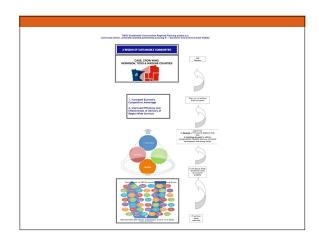
R5DC Sustainable Communities Regional Planning Consortium Mission:

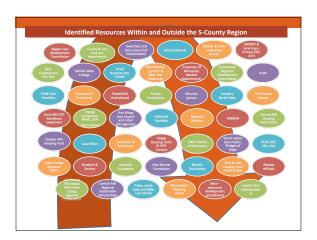
To create a Community driven - University assisted partnership around planning sustainable regions that will integrate the disciplines of housing, transportation, natural environment (land use) and economic development (including energy and local foods) that will encompass inreach strategies through HIGHLY involved civic engagement in efforts to build an inclusive region that will provide opportunities, be free from discrimination and improve the quality of life of ALL residents.

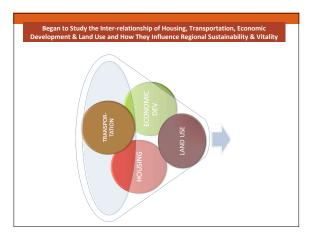
"Community" is defined as multitude of private, public and non-profit agencies as well as the clitzens of the region. "Region" is defined as: Crow Wing, Cass, Morrison, Todd and Wadena Counties located in central Minnes



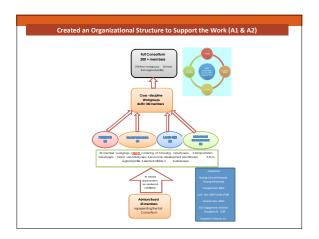




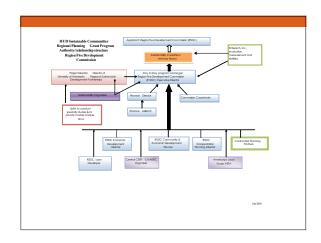


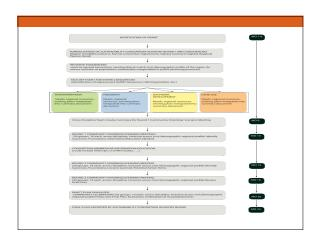












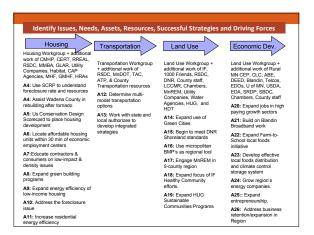
Where are we in this process?

We hosted a 200 persons kick-off are now in the divergent phase where 140 people in 4 different workgroups are gathering data, synthesizing plans, making observations, and recommendations that will include policy and funding suggestions.

On a concurrent path and as feeder info to the planning work we have 26 activities that involve:

Local Foods destitution, broadband, GreenStep Cities, alignment of foreclosure work, transit/complete streets/trail development, energy efficiencies and renewable energy cluster development, LID and conservation design development, workforce and entrepreneur development to name a few......





Accomplishments -- In Detail, A1-26

- Sustameunity Coordinator for and held a successful kick-off event uary 23 where 185 individuals from the hity (business elected officials, nent employees, low-income, students, nities of color, retirement, nonprofit, sed, and citizens) learned about the
- Nate Dorr, Regional Analysis MN DEED, synthesized existing statistics (a \$750 inkind contribution) to create a regional profile bemographics. Population Projections. Social Characteristics. Poverty, Housing Sudding Permits, Fair Market Rents, Home Sales Comparisons. Economic Characteristics, Industry Make-up, Monthly Unemployment Rates, Percent Change in Projected Laborforce, Agriculture, and Commute Shed. This was sfared with all 4 workgroups and posted on Base Camp.
- A1 & 2: Formalized the consortium and create a community driven U of MN assisted consortium: Established formal agreements Between the Consortium of the Con
 - In the March 22 Workgroup Meeting, engaged 81 individuals (from all segments of the community) in identifying key issues in the areas of Housing, Transportation, Economic Development and Land Use
 - Lanu USE

 In the April 19 Workgroup Meeting, engaged 81 individuals (from all segments of the community) in prioritizing issues in the areas of Housing, Transportation, Economic Development and Land use

 - Land use

 A3: Conservatively, more than 54 presentations have been made regarding the HUD grant.

 A4: the K-Line Rail improvement Project, Wadena, MN, was written and submitted to Federal Rail Administration to support the extension of the spur to the city's industrial park to accommodate the rebuilding efforts of businesses that were forced to rebuild after the EF-4 thomas.

Accomplishments -- In Detail, A1-26 continued

- A6: CMHP prepared an index/catalogue of affordable housing rental projects in the 5-county region. It was shared with the Housing Workgroup members and
- posted on Base Camp.

 A8: A meeting was held with Habitat for Humanity to explore. Plans are being made to convene local Utility Providers, CAP agencies, Habitat for Humanity to determine what resources already exist to promote and help low-income homeowners make their homes more energy efficient.
- cluster.

 Ad/10: The foreclosure rates were synthesized as part of the DEED profile for review by all 4 workgroups.

 A11: CERT & R5DC working to develop a energy RLF that will be used as a pitot that can be replicated throughout MN and will assist in PACE development.
- A12: The Transportation Workgroup synthesized and continues to review existing transportation plans and reports. One project underway is the Camp Ripley Veterans State Trail. The Bolton & Menk firm was awarded a grant to conduct a feasibility/corridor study.
- A13: On May 9th, members of the partnership will meet with MN DOT at the SCAMPI meeting.
- A12/13: The administrators of Cass, Crow-Wing, Wadena, Morrison, and Todd counties agreed to allow veterans within the region to go to the closest county office for service rather than needed to drive to the county seat in which they reside. This will increase access for veterans and decrease WMTs.
- and decrease VMTs.
 A5/4: The Initiative Foundation, R5DC, U of MN Extension and Central MN Clean Energy Resource Team (CERT) members hosted Cft Conversations in 29 cities to explore how to align resources for a brighter/sustainable future. The Green-Step Cities program, which is a eneighborhood sustainability standard, was included as part of the presentation. This includes the Conservation Design Score Card.
- includes the Conservation Design Score Card.
 A15. The DNR has allocated 30% of Sharon
 Pleifer's time to work on the HUD grant to
 further meeting DNR Shoreland Standards on a
 regional level.
 A16. Working with the City of Brainerd, Brainerd
 Chamber of Commerce, and Sumption
 Environmental, a LCDMR proposal, using HUD
 as the local match has been submitted, to: 1)
 facilitate Community-based conservation
 facilitate or mainty-based conservation
 standards and BMPs, 3) enhance crossconsultation in governance, and 4) plan for
 integrated recreation trails and facilities.

Accomplishments -- In Detail, A1-26 continued

- ✓ A17: MN Renewable Energy Markeplace (MNREM) and representatives from the HUD grant have been corresponding regarding ways to leverage HUD grants and use the Preferred Sustainability Status to further the work of
- MNREM in the five-county region
 A18: The Initiative Foundation has successfully
 recruited a representative from Pine River to
 become involved in the HUD workgroups and to
 bring back information from the 5-county regional
 planning process to share with those involved in
 local planning.
- local planning.

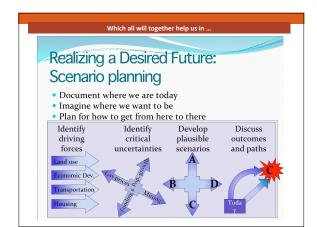
 'A19: Staff from Hunt Utility Group Sustainable
 Community Programs are participating in all
 workgroup meetings. Discussions are being held
 to explore using the campus to launch the
 educational sessions of the HUD grant.
- A20. The Women's Fund sponsored Presenting Yourself, a series of 3, 30-minutes seminars on becoming successful employees. There were xxx low-income young women from Central Lakes College who participated in libe using leveraged resources from NM Power to prepare an 6 proposition of international form the many form the professional development series. Also using everaged resources from NM Power to prepare an 6 proposition of internations in the renewable energy industry.
- A22 & 23: Work is continuing to implement a Farm to School model in Region 5, assisting local growers and citizens on exploring ways to efficiently and effectively move local foods to local institutions
- A25: Wrote proposal to GWDC/OES and began to explore the use of Rural Entrepreneurship Development II: Measuring Impact on the Triple Bottom Line
- Bottom Line

 A26: Successfully engaged a number of our partners (independent School District 482.

 Central Lakes College, City of Little Falls, Little Falls, Little Falls Little Falls Little Falls Little Falls Chamber of Commerce, Morrison County Historical Society, Golden Shovel Agency.

 Initiative Foundation in obtaining a U of MN

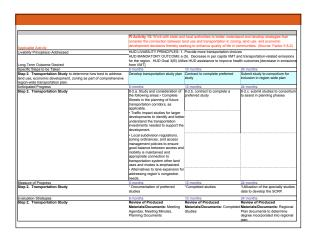
 the U of MN will help the group identify key features and landmarks in the community and provide 10 to 12 hours of instruction in community development and 3-D modelling tools.



	Mars 10:0	kgroup meeting 1 ch 22, 2011 0am – 1:00pm Lodge in Baxter	Workgroup meeting 2 April 19, 2011 10:00am – 1:00pm The Lodge in Baxter	Workgroup meeting 3 May 24, 2011 10:00am – 1:00pm The Lodge in Baxter	Aug 10:0	kgroup meeting 4 ust 23, 2011 0am = 1:00pm Lodge in Baxter	Workgroup meeting 5 Sept. 20, 2011 10:00am – 1:00pm The Lodge in Baxter
Agenda	+Ove +Prir guid +Wo +Bas As 4 +Intro +Dis to th +Rev +Rev prac +Key to be +Ider to be issue +Rev	single group rivined of purpose cipies and guidelines to cour work. Framelings cour work Framelings cours cours framelings cours fr	As 4 separate Workingroup - Report on Homework - Plegot on Homework - Report on Homework - Report on Homework - Report of Homework - Re	As a single group "Create glausible future scenarios - Euritherd group "Report on Homework "Report on Homework		Report on Homework Dialog on recommendations (possibly mix-up Workgroup members to discuss cross- issues cross- issues cross- to commendations Draft recommendations Parallinder of next meeting Evaluation	As a single group "bling on connecting-locationing with other plans with other plans "hepot not homeous," when of a homeous, when of a homeous, when of a homeous for encounter of the connection of the connecti
Home- work		Discuss issues with others you know, are they the right ones? Anything missing? Data or key issue information gathering, assign small teams?	Discuss key issues with others you know	 Assign subsections to small teams for enrichment 		How does each recommendation affect other planning areas? What are key coordinating issues?	Finalize recommendations

PI Activity 12: Determine the multi- model transportation options available froughout entire region to ensure mobility needs for individuals and workforce are met. (Especially low- income) (Source: Factor 5 8-1)	R5DC - Transportation Dept.	& make recommendations to reduce VMT	any transit projects funded (TAC or other sources). Work on Camp Ripley trails, Metropolitan planning trails work, transit investment plan, SRTS planning. Any SHIP programs that promote trail use or bike use.
PI Activity 13: Work with state and local authorities to better understand and develop strategies that consider the connection between land use and transportation in zoning, land use, and economic development decisions thereby seeking to enhance quality of life in communities. (Source: Factor 5 8-		Transportation study submitted to consortium for inclusion in region- wide plan.	The MN DOT statewide plan.

	PI Activity 12: Determine the multi-model transportation options available throughout entire region to ensure mobility needs for individuals and workforce are met. (Especially low-				
Applicable Activity	income) (Source: Factor 5 8-1)				
ivability Principle(s) Addressed	HUD LIVABILITY PRINCIPLE	S: 1. Provide more transportation	on choices		
	HUD MANDATORY OUTCOME a (5). Decrease in per capita VMT and transportation- related emissions for the region. HUD Goal 3(B) Utilize HUD assistance to improve heal				
ong Term Outcome Desired	outcomes [decrease in emissions from VMT]				
Specific Steps to be Taken	6 months	12 months	24 months		
Step 1: Transportation Assessment. Determine the multi-			Develop recommendations		
model transportation options available throughout entire	opportunities and incorporate	VMT	regarding VMT as plan of the		
region	into the regional planning		regional plan		
Anticipated Progress	work 6 months	12 months	24 months		
Step 1: Transportation Assessment.	8-1 a Continue to work with		8-1 c Set forth		
	MNDOT to study of existing	terms of decrease in	recommendations as part of		
	public transit services and	emissions from VMT, funding	regional planning process		
	plans, intercity bus, volunteer	options available and			
	driver programs, rideshare	incorporate these into regional	1		
	(e.g., carpool and vanpools)	planning process			
	potential, need and availability				
	of park and pool facilities.				
	alternative fuel technologies.				
	etc.: incorporate information				
	into Rounds 1, 2, 3 and final				
	planning efforts above.				
Measure of Progress	6 months	12 months	24 months		
Step 1: Transportation Assessment.	* Review of planning	* Review of planning	Review of planning		
	documents to determine the	documents to determine the	documents to determine the		
	degree of Integration of	degree of Integration of	degree of Integration of		
		transportation information into			
	planning process,	planning process,	planning process,		
Evaluation Strategies	6 months	12 months	24 months		
Step 1: Transportation Assessment.	Review of Produced	Review of Produced	Review of Produced		
step 1. Humsportation Assessment.	Materials/Documents:	Materials/Documents:	Materials/Documents:		
	Meeting Agendas, Meeting		Meeting Agendas, Meeting		
	Minutes, Planning Documents				



Emerging transportation

- Promote Compete Streets, Walkable communities and Safe Routes
- Affordable housing should be near multi-source of transportation options
- · Share the road striping and low hanging transportation options
- Reduce VMT by encourage LUG's to expand affordable housing within a 30min commute to employment centers.
- Economic development ties include development of a local foods distribution system and transit between our educational institutions.
- Promotion of ride-share and effective use of transit systems.

Why do this?

- 1. This is how we must adapt to the "new norm"....new way of doing business, as we need to address the current demand/needs.
- 2. New opportunities, new relationships.
 - new BMP's (use of political, social, fiscal capital)
 - shared data MNCompass, MHFA webportal, preservation/enhancement for additional information...ask different questions.
 - Funding of regionally significant projects with private/ public partnerships
 • CLC transit
- 5. Leverage existing plans: MN GO, Transit coordination plan





Questions for you.....

- 1. What options do you consider viable to reduce RURAL VMT's?
- 2. What policies and funding mechanisms do we need to make this happen?
- 3. How can we include MnDOT?